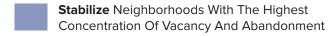
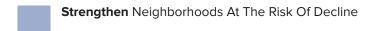
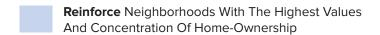
FIGURE 1. APPROACH MAP

Neighborhoods









Cores

Redevelop Sites With Significant Potential







Projects

Markers





Transit Stops

Construct Gateways

Redesign Interchanges



Construct Roundabouts

Trails And Streets

New / Improved Street Existing Multi-Purpose Trail • • • • • Proposed Multi-Purpose Trail Complete Street

IIIIIIIIIIII Proposed BRT

